

CONTENTS

1.0	Introduction	03
2.0	Baseline	04
3.0	Development Principles	13
4.0	Options Development	18

CONTACTS





DOCUMENT HISTORY

Revision code:	Prepared by:	Approved by:	Issue Date:
Working Draft 1	AL	JP	23.08.2021
Working Draft 2	AL	JP	23.08.2021
Draft 3	AL	JP	24.08.2021
Draft 4	AL	JP	09.11.2021

Ordnance Survey data © Crown Copyright. All rights reserved. Lathams licence number 100006736. 2021.

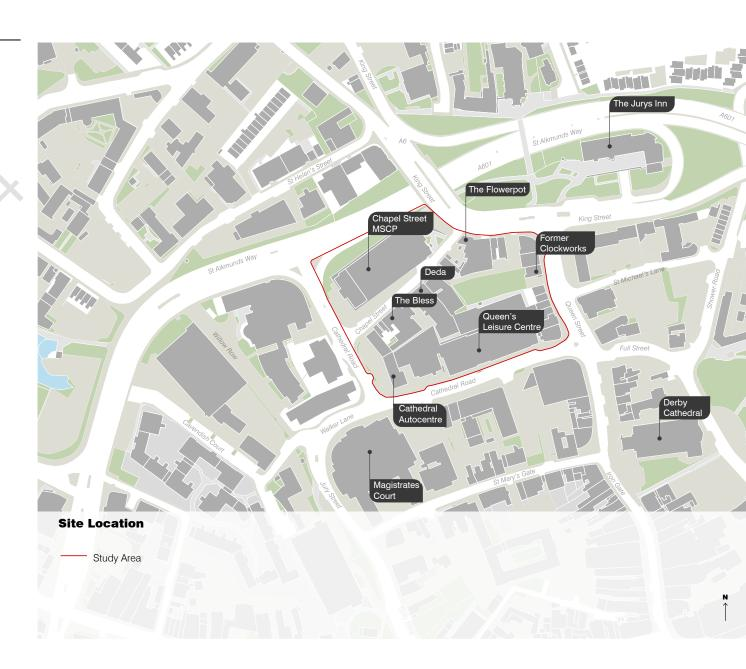
1.0 INTRODUCTION

1.1 Overview

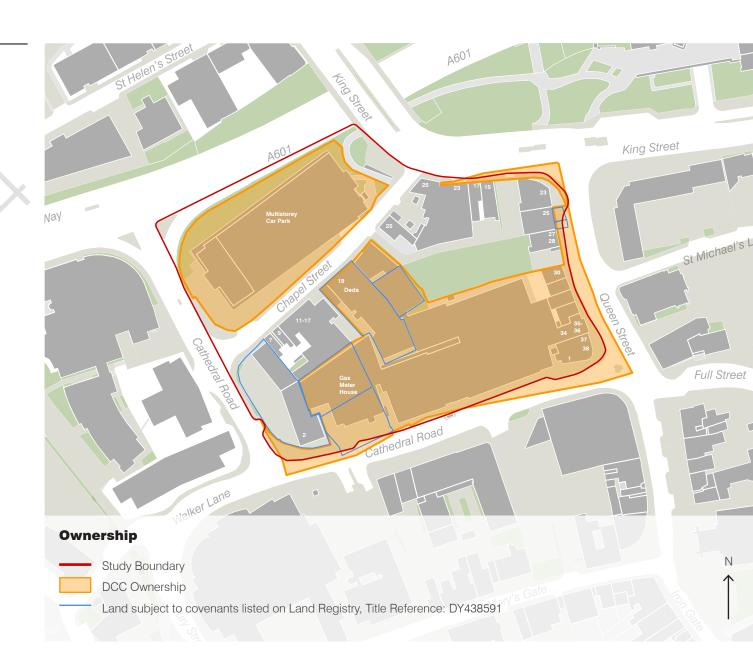


2.0 BASELINE

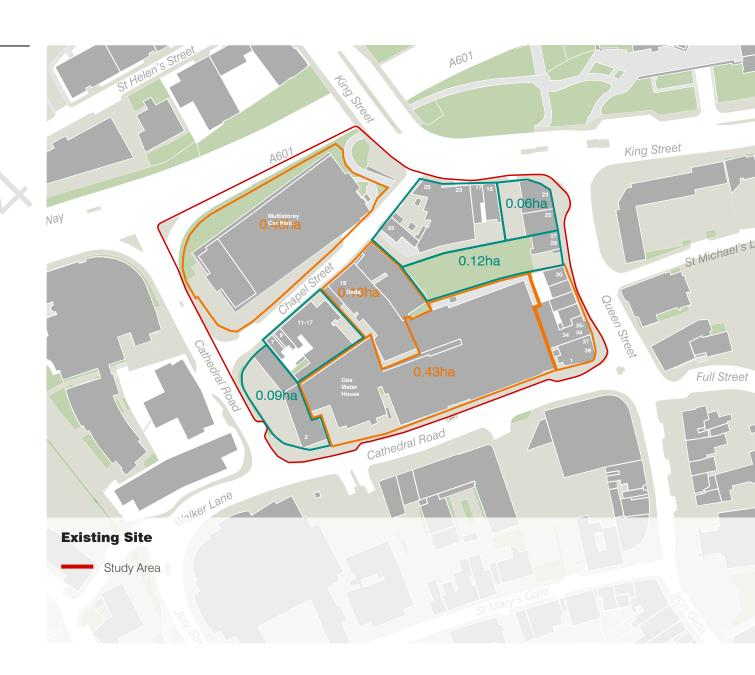
2.1 Location



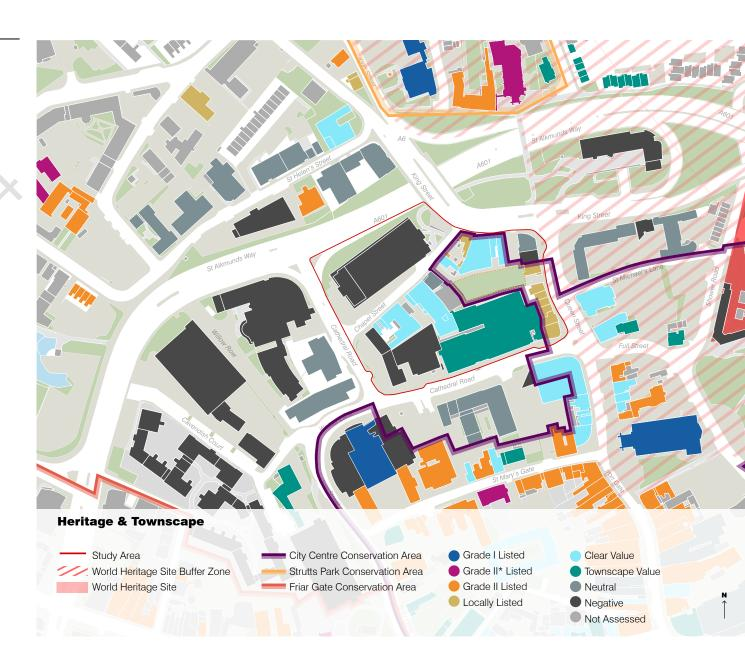
2.3 Ownership



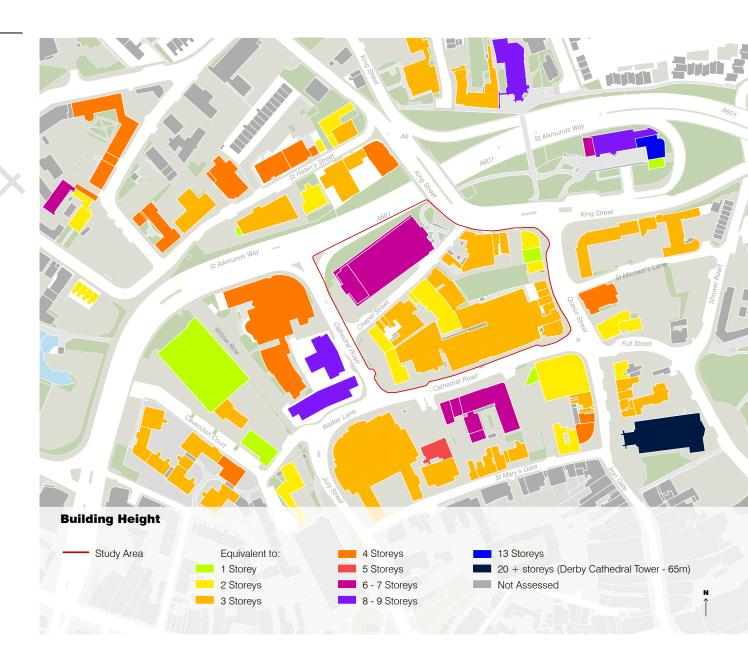
2.2 Description



2.4 Heritage & Townscape



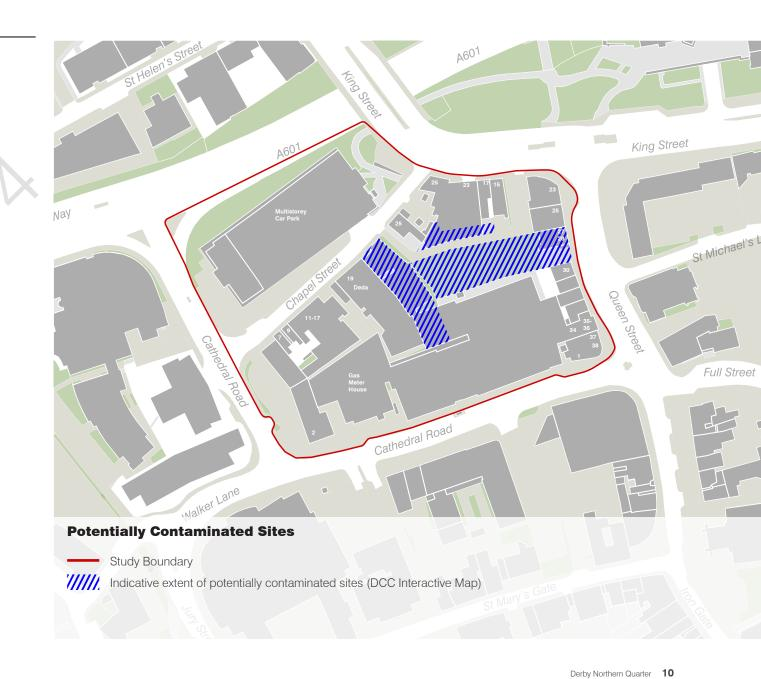
2.5 Building Height



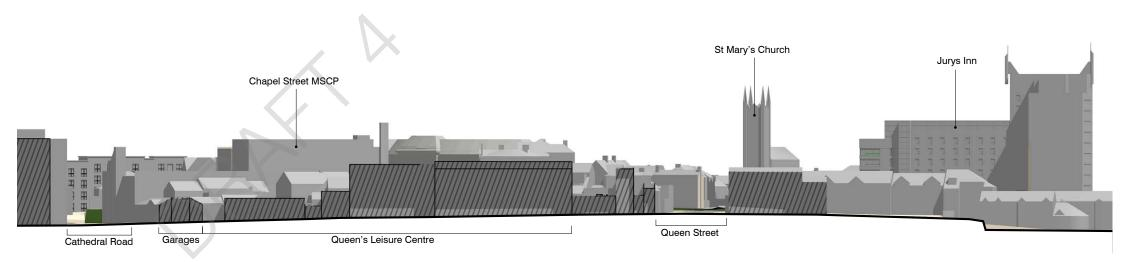
2.6 Existing Tree Cover

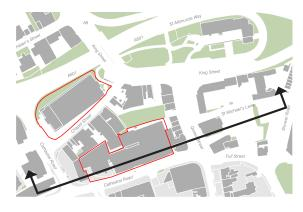


2.7 Potentially Contaminated Sites

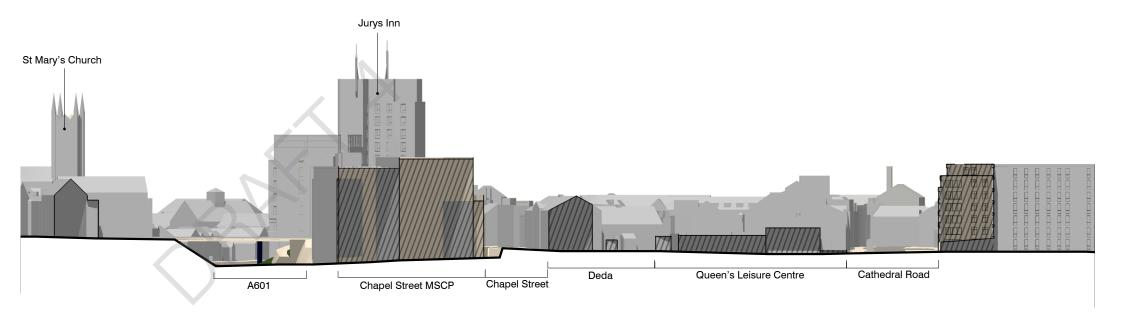


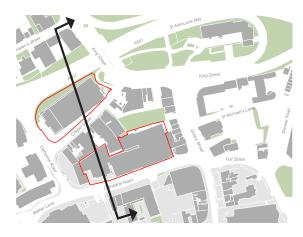
Section A



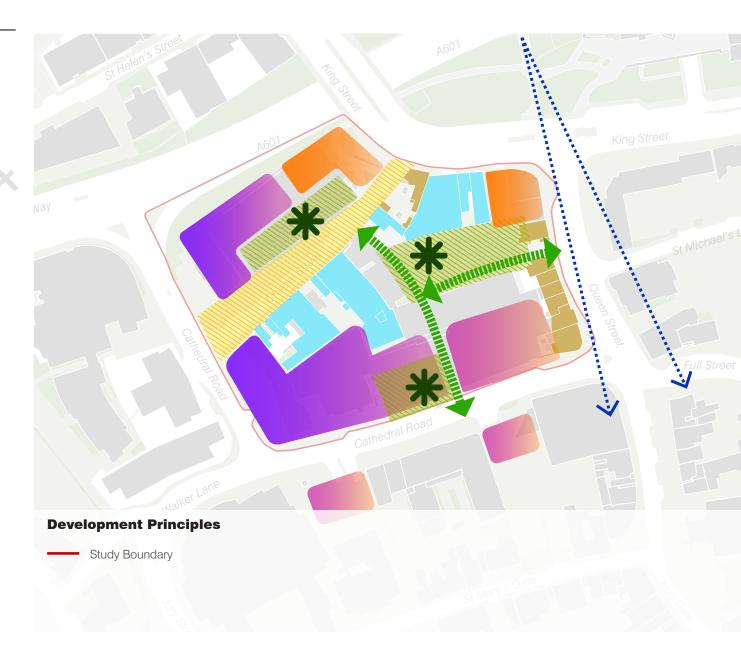


Section B

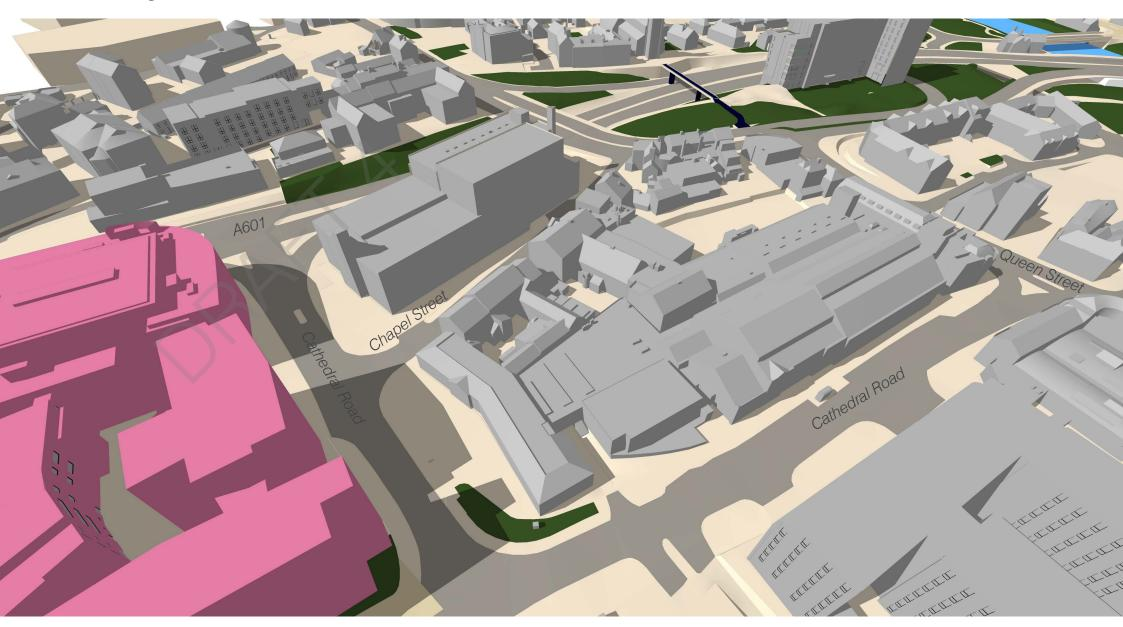




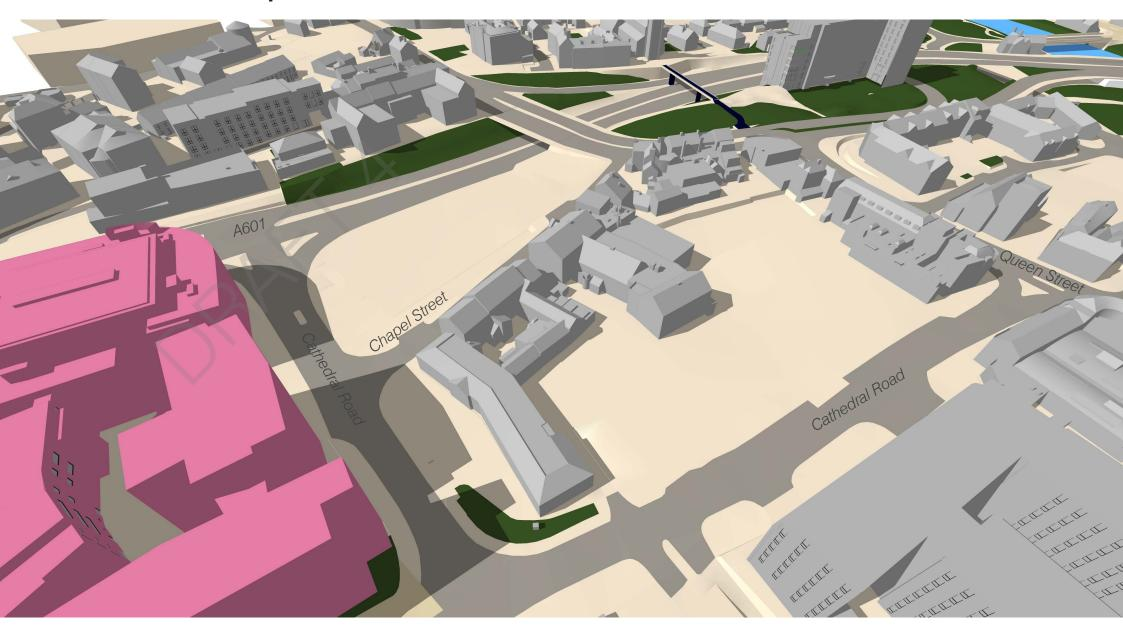
3.0 DEVELOPMENT PRINCIPLES



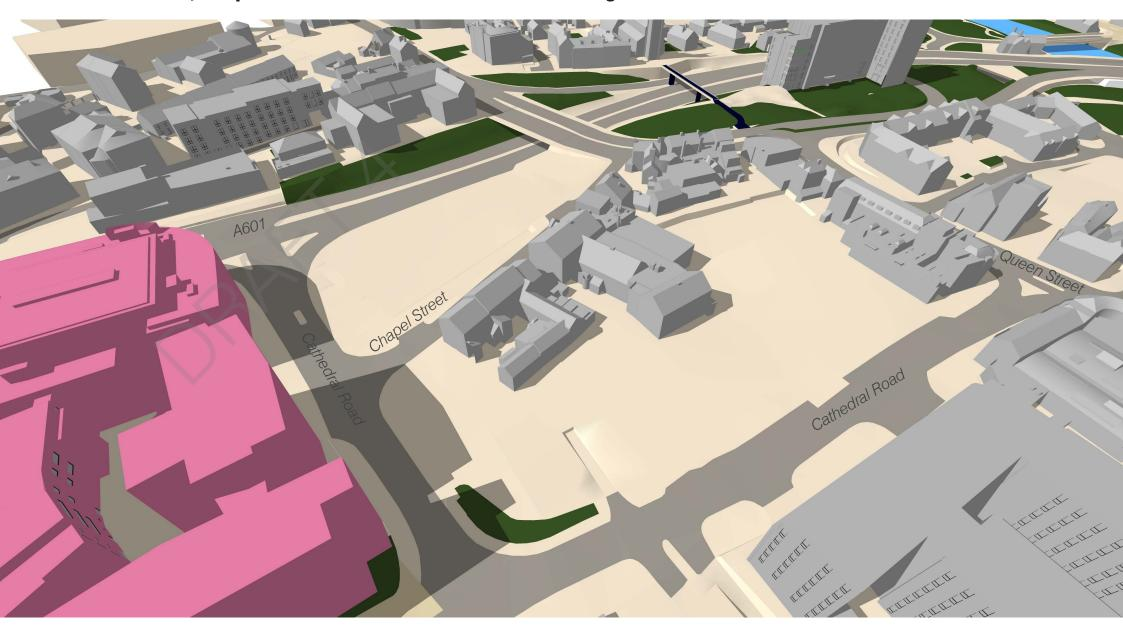
Existing Site



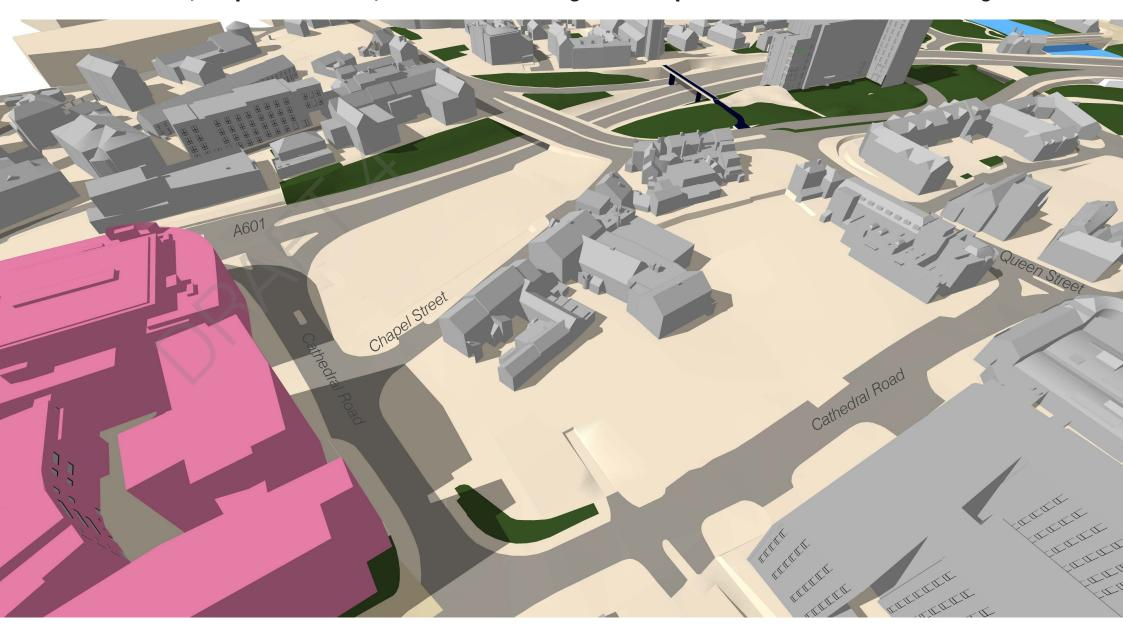
Loss of QLC and Chapel Street MSCP



Loss of QLC, Chapel Street MSCP and Cathedral Road Garages



Loss of QLC, Chapel Street MSCP, Cathedral Road Garages and shops on corner of Queen Street & King Street



4.0 OPTIONS DEVELOPMENT

4.1 Option A - Student Accommodation



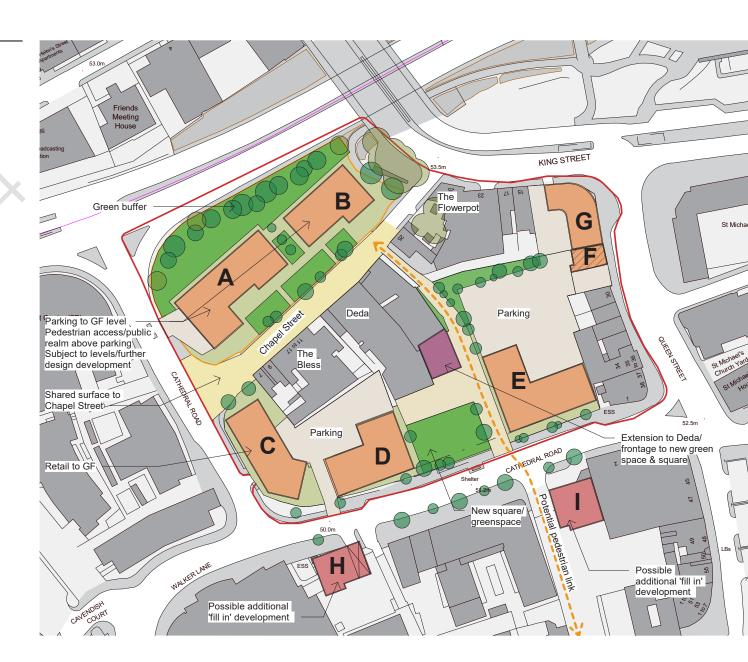
OPT A - View 1



OPT A - View 2



4.2 Option B - Residential & Student Accommodation



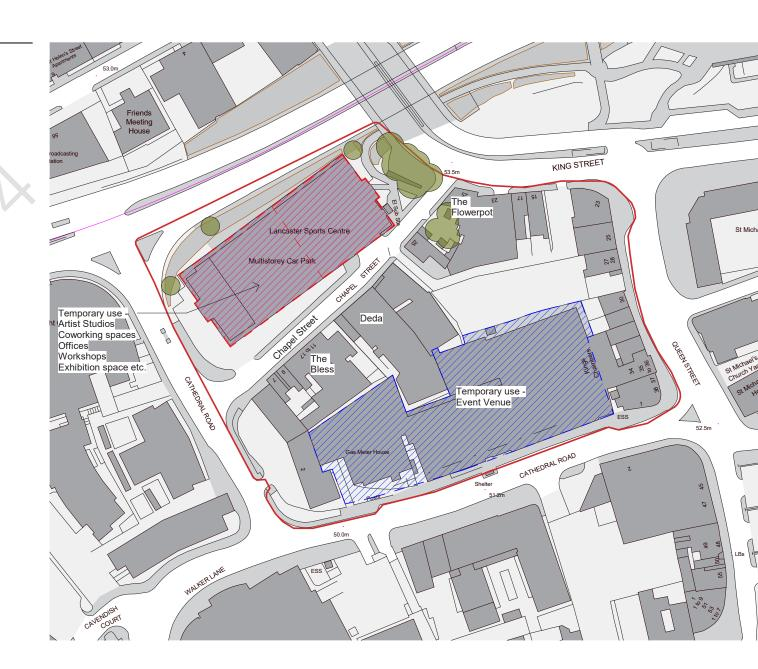
OPT B - View 1



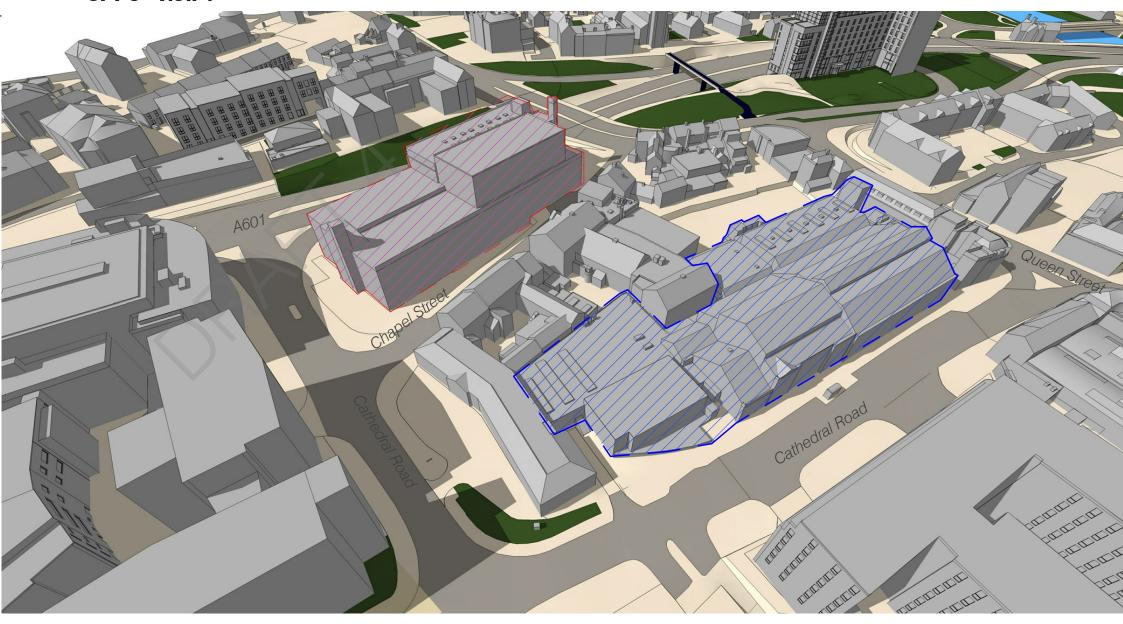
OPT B - View 2



4.2 Option C - Temporary Uses



OPT C - View 1



OPT C - View 2



