# Transforming Cities - A cleaner, greener and better connected City

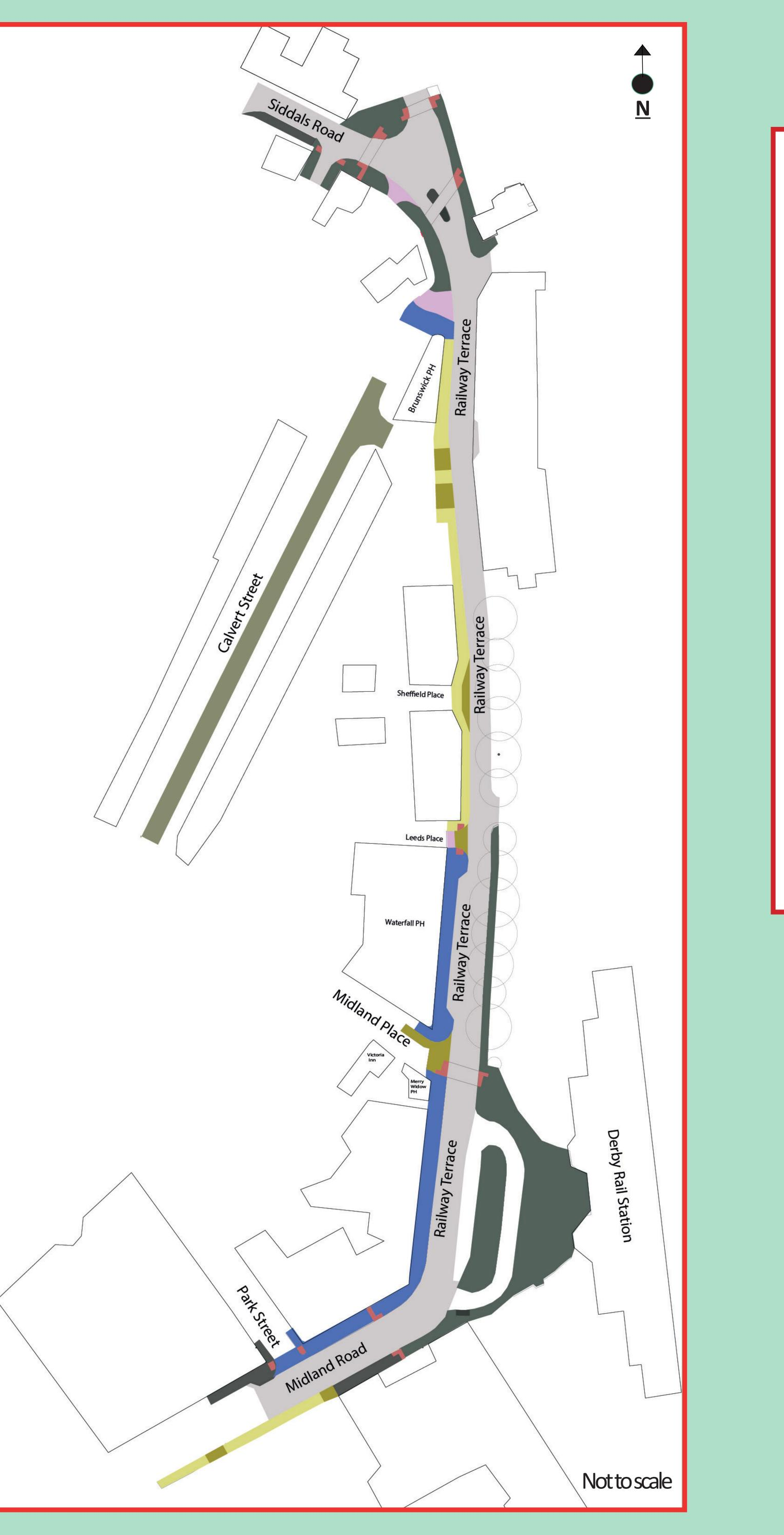
## **Railway Station Area Proposed Layout**

#### **Materials Palette**

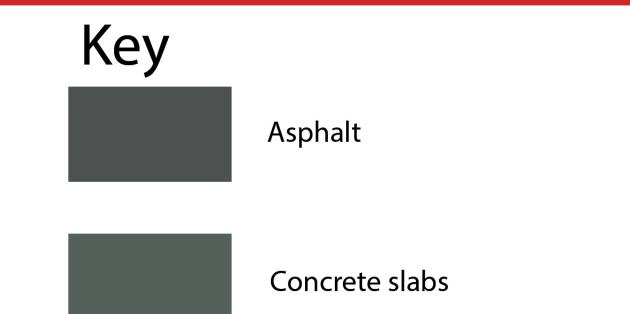


Yorkstone paving

AN AREA A CONTRACTOR OF A DESCRIPTION OF A










Buff coloured resin bonded gravel



Yorkstone setts





### Ketley blue pavers



### Granite setts

#### Scheme summary

Public consultation was carried out earlier this year relating to the above proposals.

• The scheme provides improved facilities for pedestrians and formalises the cycle routes leading to the Railway Station and the Riverside Path, also known as National Cycle Network Route 6.

• Improvements to be undertaken include large scale improvements to the footways between Midland Road and Siddals Road, in keeping and complimenting the Railway Conservation Area, including a surface treatment to Calvert Street matching the surface treatment previously applied to Midland Place.

- The scheme will provide wider footways, improved controlled Toucan crossings, with reduced crossing distances. Improved parking areas, new street lighting and improvements to CCTV.
- As part of the scheme the carriageway between Midland Road and Siddals Road will be entirely resurfaced.

